

Major Road:HALIBURTON RDMinor Road:DEL MONTE AVEMunicipality:District of Saanich

File Name: Haliburton Rd and Del Monte Ave - October 2023.xlsx

Location #: TIN001622 **Count ID:** 2023065

Date: October 25, 2023

Day-of-week: Wednesday

Intersection Type: 3-leg
Signalized: No

Weather: Partly cloudy, 10°

Vehicle Classification: Car, Trucks, Pedestrian, Bikes

Time of Day	Start	End	Duration
AM	07:30	09:30	02:00
MD	-	-	-
PM	14:00	18:00	04:00
Total	07:30	18:00	06:00

Notes

Comments

Wed Oct 25, 2023

Full Length (7:30 AM-9:30 AM, 2 PM-6 PM) All Classes (Motorcycles, Lights, Single-Unit Trucks, Articulated Trucks, Buses, Pedestrians, Bicycles on Road, Bicycles on Crosswalk)

All Movements

ID: 1125902, Location: 48.514216, -123.378549,

Site Code: TIN001622



McElhanney

Provided by: McElhanney Kamloops 710 Laval Crescent, Kamloops, BC, V2C5P3, CA

Leg Direction	Del Mo		e				Del Mo Westbo	onte Av	e				Driv Nor		-			Halibur Southbo						
Time	L	Т	R	U	App	Ped*	L	Т	R	U	App P	»hed	L	Т	R	II A	App Ped [*]		T		U	Арр	Ped*	Int
2023-10-25 7:30AM	2	13	0	0	15	0	0	46		0	47	0	0	0	0	0	0 1	. 0	0	28	0	28	3	90
7:45AM	9	39	0	0	48	1	0	57	1	0	58	0	0	0	0	0	0 (0	43	0	45	3	151
Hourly Total	11	52	0	0	63	1	0	103	2	0	105	0	0	0	0	0	0 1	_	0	71	0	73	6	241
8:00AM	5	28	0	0	33	1	0	58	1	0	59	0	0	0	0	0	0 (_	0	48	0	50	2	142
8:15AM	8	37	0	0	45	1	0	56		0	57	0	0	0	0	0	0 (_	0	46	0	48	5	150
8:30AM	10	51	0	0	61	0	0	77		0	80	0	0	0	0	0	0 (_	0	36	0	37	2	178
8:45AM	39	58	0	0	97	2	0	72		0	82	0	0	0	0	0	0 (0	53	0	56	9	235
Hourly Total	62	174	0	0	236	4	0	263	15	0	278	0	0	0	0	0	0 (0	183	0	191	18	705
9:00AM	11	36	0	0	47	0	0	50	5	0	55	0	0	0	0	0	0 (_	0	30	0	31	1	133
9:15AM	6	25	0	0	31	0	0	26	2	0	28	0	0	0	0	0	0 (5	0	21	0	26	1	85
Hourly Total	17	61	0	0	78	0	0	76	7	0	83	0	0	0	0	0	0 (6	0	51	0	57	2	218
2:00PM	6	26	0	0	32	0	0	42	0	0	42	0	0	0	0	0	0 (0	0	29	0	29	4	103
2:15PM	5	29	0	0	34	0	0	32	0	0	32	0	0	0	0	0	0 (3	0	21	0	24	0	90
2:30PM	8	39	0	0	47	0	0	37	1	0	38	0	0	0	0	0	0 (0	0	25	0	25	2	110
2:45PM	10	50	0	0	60	0	1	39	0	0	40	0	0	0	0	0	0 (0	0	25	0	25	1	125
Hourly Total	29	144	0	0	173	0	1	150	1	0	152	0	0	0	0	0	0 (3	0	100	0	103	7	428
3:00PM	14	49	0	0	63	0	0	32	4	0	36	0	0	0	0	0	0 (3	0	27	0	30	7	129
3:15PM	11	67	0	0	78	0	0	80	4	0	84	0	0	0	0	0	0 4	6	0	59	0	65	38	227
3:30PM	13	50	0	0	63	3	0	49	5	0	54	0	0	0	0	0	0 1	. 1	0	26	0	27	3	144
3:45PM	10	36	0	0	46	1	0	34	0	0	34	0	0	0	0	0	0 (1	0	29	0	30	8	110
Hourly Total	48	202	0	0	250	4	0	195	13	0	208	0	0	0	0	0	0 5	11	0	141	0	152	56	610
4:00PM	8	40	0	0	48	1	0	28	0	0	28	0	0	0	0	0	0 2	3	0	25	0	28	4	104
4:15PM	12	38	0	0	50	0	0	38	0	0	38	0	0	0	0	0	0 (0	0	18	0	18	1	106
4:30PM	12	37	0	0	49	0	0	43	2	0	45	0	0	0	0	0	0 (0	0	20	0	20	3	114
4:45PM	15	46	1	0	62	0	0	41	1	0	42	0	0	0	0	0	0 1	. 2	0	23	0	25	9	129
Hourly Total	47	161	1	0	209	1	0	150	3	0	153	0	0	0	0	0	0 3	5	0	86	0	91	17	453
5:00PM	10	68	0	0	78	0	0	36	1	0	37	0	0	0	0	0	0 (1	0	18	0	19	1	134
5:15PM	13	61	0	0	74	0	0	35	4	0	39	0	0	0	0	0	0 (1	0	18	0	19	4	132
5:30PM	18	45	0	0	63	0	0	55	2	0	57	0	0	0	0	0	0 (3	0	36	0	39	4	159
5:45PM	3	43	0	0	46	0	0	31	2	0	33	0	0	0	0	0	0 (1	0	16	0	17	13	96
Hourly Total	44	217	0	0	261	0	0	157	9	0	166	0	0	0	0	0	0 (6	0	88	0	94	22	521
Total	258	1011	1	0 1	1270	10	1	1094	50	0	1145	0	0	0	0	0	0 9	41	0	720	0	761	128	3176
% Approach	20.3%	79.6%	0.1% ()%	-	-	0.1% 9	95.5%	4.4% 0	%	-	-	0%	0%	0% (0%	-	5.4%	0% 9	94.6% 0	%	-	-	-
% Total	8.1%	31.8%	0% 0	% 40	0.0%	-	0% 3	34.4%	1.6% 0	% 3	36.1%	-	0%	0%	0% (0%	0%	1.3%	0% 2	22.7% 0	% 2	4.0%	-	-
Motorcycles	0	2	0	0	2	-	0	2	0	0	2	-	0	0	0	0	0	- 0	0	0	0	0	-	4
% Motorcycles	0%	0.2%	0% 0	% 0).2%	-	0%	0.2%	0% 0	%	0.2%	-	0%	0%	0% (0%	-	- 0% (0%	0% 0	%	0%	-	0.1%
Lights	243	997	1	0 1	1241	-	1	1061	42	0	1104	-	0	0	0	0	0	- 38	0	713	0	751	-	3096
% Lights	94.2%	98.6%	100% ()% 97	7.7%	-	100% 9	97.0% 8	34.0% 0	% 9	96.4%	-	0%	0%	0% (0%	-	92.7%	0% 9	99.0% 0	% 9	8.7%	-	97.5%
Single-Unit Trucks	1	3	0	0	4	-	0	7	0	0	7	-	0	0	0	0	0	- 1	0	2	0	3	-	14
% Single-Unit Trucks	0.4%	0.3%	0% 0)% 0).3%	-	0%	0.6%	0% 0	%	0.6%	-	0%	0%	0% (0%	-	2.4%	0%	0.3% 0	%	0.4%	-	0.4%
Articulated Trucks	0	0	0	0	0	-	0	0	0	0	0	-	0	0	0	0	0	- 0	0	0	0	0	-	0
% Articulated Trucks	0%	0%	0% 0)%	0%	-	0%	0%	0% 0	%	0%	-	0%	0%	0% (0%	=	- 0% (0%	0% 0	%	0%	-	0%
Buses	13	5	0	0	18	-	0	20	8	0	28	-		0			0	- 0	0	1	0	1	-	47
% Buses	5.0%	0.5%	0% 0		.4%	-	0%	1.8% 1	6.0% 0	%	2.4%	-	0%				-	- 0% (0%	0.1% 0	%	0.1%	-	1.5%
Bicycles on Road	1	4	0		5	-	0	4	0		4	-	0	0	0	0	0		0	4		6	-	15
% Bicycles on Road	0.4%	0.4%	0% 0)% 0).4%	-	0%	0.4%	0% 0	%	0.3%	-	0%	0%	0%	0%	-	4.9%	0%	0.6% 0	%	0.8%	-	0.5%
Pedestrians	-	-	-	-	-	9	-	-	-	-	-	0	-	-	-	-	- (-	-	-	-	125	
% Pedestrians	-	-	-	-	- (90.0%	-	-	-	-	-	-	-	-	-	-	- 100%	-	-	-	-	- 9	97.7%	-
Bicycles on Crosswalk	-	-	-	-	-	1	-	-	-	-	-	0	-	-	-	-	- (_	-	-	-	-	3	
% Bicycles on Crosswalk	-	-	-	-	- 1	10.0%	-	-	-	-	-	-	-	-	-	-	- 0%	-	-	-	-	-	2.3%	-

*Pedestrians and Bicycles on Crosswalk. L: Left, R: Right, T: Thru, U: U-Turn

Wed Oct 25, 2023

Full Length (7:30 AM-9:30 AM, 2 PM-6 PM) All Classes (Motorcycles, Lights, Single-Unit Trucks, Articulated Trucks, Buses, Pedestrians, Bicycles on Road, Bicycles on Crosswalk) All Movements

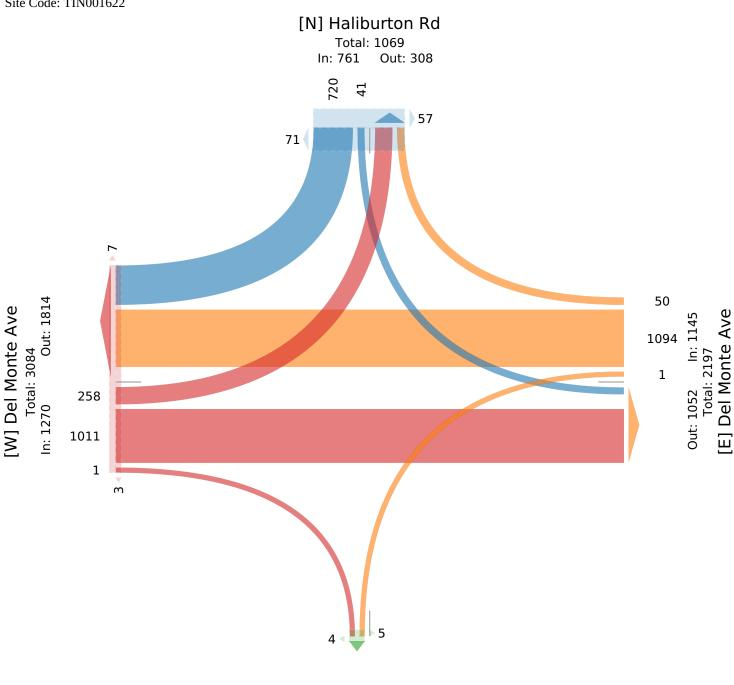
ID: 1125902, Location: 48.514216, -123.378549,

Site Code: TIN001622



McElhanney

Provided by: McElhanney Kamloops 710 Laval Crescent, Kamloops, BC, V2C5P3, CA



Out: 2

In: 0

Total: 2 [S] Driveway

Wed Oct 25, 2023

AM Peak (8 AM - 9 AM) - Overall Peak Hour All Classes (Motorcycles, Lights, Single-Unit Trucks, Articulated Trucks, Buses, Pedestrians, Bicycles on Road, Bicycles on Crosswalk)

All Movements

ID: 1125902, Location: 48.514216, -123.378549,

Site Code: TIN001622



McElhanney

Provided by: McElhanney Kamloops 710 Laval Crescent, Kamloops, BC, V2C5P3, CA

Leg															ewa	-				Haliburton Rd							
Direction	Eastbo	und						Wes	tbound					Nort	hbo	und				Southbo	ounc	i					
Time	L		T	R	U	App	Ped*	L	T	R	U	App P	ed*	L	T	R	U A	App 1	Ped*	L	T	R	U	App	Ped*	Int	
2023-10-25 8:00AM	5		28	0	0	33	1	0	58	1	0	59	0	0	0	0	0	0	0	2	0	48	0	50	2	142	
8:15AM	8		37	0	0	45	1	0	56	1	0	57	0	0	0	0	0	0	0	2	0	46	0	48	5	150	
8:30AM	10		51	0	0	61	0	0	77	3	0	80	0	0	0	0	0	0	0	1	0	36	0	37	2	17	
8:45AM	39		58	0	0	97	2	0	72	10	0	82	0	0	0	0	0	0	0	3	0	53	0	56	9	23	
Total	62	1	174	0	0	236	4	0	263	15	0	278	0	0	0	0	0	0	0	8	0	183	0	191	18	70	
% Approach	26.3%	73.7	7% 0	% 0	%	-	-	0%	94.6%	5.4%	0%	-	-	0% ()%(0% ()%	-	-	4.2%	0%	95.8%	0%	-	-		
% Total	8.8%	24.7	7% 0	% 0	% З	33.5%	-	0%	37.3%	2.1%	0%	39.4%	-	0% ()%(0% ()%	0%	-	1.1%	0%	26.0%	0%	27.1%	-		
PHF	0.397	0.7	759	-	-	0.612	-	-	0.854	0.375	-	0.848	-	-	-	-	-	-	-	0.667	-	0.863	-	0.853	-	0.75	
Motorcycles	0		0	0	0	0	-	0	0	0	0	0	-	0	0	0	0	0	-	0	0	0	0	0	-		
% Motorcycles	0%	(0% 0	% 0	%	0%	-	0%	0%	0%	0%	0%	-	0% ()%(0% ()%	-	-	0%	0%	0%	0%	0%	-	09	
Lights	56	1	172	0	0	228	-	0	253	9	0	262	-	0	0	0	0	0	-	7	0	183	0	190	-	68	
% Lights	90.3%	98.9	9% 0	% 0	% 9	96.6%	-	0%	96.2%	60.0%	0%	94.2%	-	0% ()%(0% ()%	-	-	87.5%	0%	100%	0%	99.5%	-	96.5%	
Single-Unit Trucks	1		0	0	0	1	-	0	2	0	0	2	-	0	0	0	0	0	-	1	0	0	0	1	-		
% Single-Unit Trucks	1.6%	(0% 0	% 0	%	0.4%	-	0%	0.8%	0%	0%	0.7%	-	0% ()%(0% ()%	-	-	12.5%	0%	0%	0%	0.5%	-	0.6%	
Articulated Trucks	0		0	0	0	0	-	0	0	0	0	0	-	0	0	0	0	0	-	0	0	0	0	0	-		
% Articulated Trucks	0%	(0% 0		%	0%	-	0%	0%	0%	0%	0%	-	0% ()%(0% ()%	-	-	0%	0%	0%	0%	0%	-	0%	
Buses	5		1	0	0	6	-	0	8	6	0	14	-	0	0	0	0	0	-	0	0	0	0	0	-	20	
% Buses	8.1%	0.6	6% 0	% 0	%	2.5%	-	0%	3.0%	40.0%	0%	5.0%	-	0% ()%(0% ()%	-	-	0%	0%	0%	0%	0%	-	2.8%	
Bicycles on Road	0		1	0	0	1	-	0	0	0	0	0	-	0	0	0	0	0	-	0	0	0	0	0	-		
% Bicycles on Road	0%	0.6	6% 0	% 0	%	0.4%	-	0%	0%	0%	0%	0%	-	0% ()%(0% ()%	-	-	0%	0%	0%	0%	0%	-	0.1%	
Pedestrians	-		-	-	-	-	3	-	-	-	-	-	0	-	-	-	-	-	0	-	-	-	-	-	17		
% Pedestrians	-		-	-	-	- '	75.0%	-	-	-	-	-	-	-	-	-	-	-	-	-	-	-	-	-	94.4%		
Bicycles on Crosswalk	-		-	-	-	-	1	-	-	-	-	-	0	-	-	-	-	-	0	-	-	-	-	-	1		
% Bicycles on Crosswalk	-		-	-	-	- 1	25.0%	-	-	-	-	-	-	-	-	-	-	-	-	-	-	-	-	_	5.6%		

^{*}Pedestrians and Bicycles on Crosswalk. L: Left, R: Right, T: Thru, U: U-Turn

Wed Oct 25, 2023

AM Peak (8 AM - 9 AM) - Overall Peak Hour All Classes (Motorcycles, Lights, Single-Unit Trucks, Articulated Trucks, Buses, Pedestrians, Bicycles on Road, Bicycles on Crosswalk) All Movements

ID: 1125902, Location: 48.514216, -123.378549,

Site Code: TIN001622

Out: 446

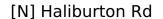
In: 236

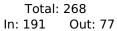
[W] Del Monte Ave

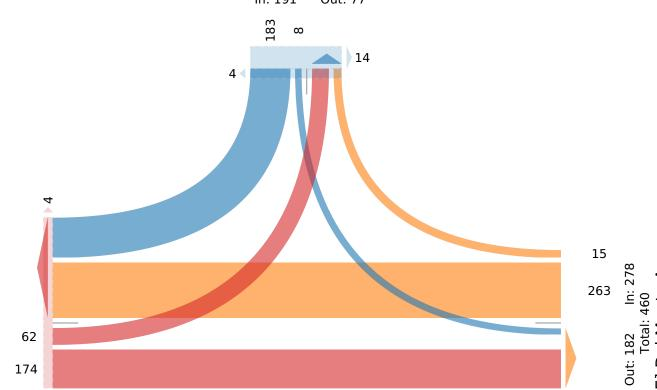


McElhanney

Provided by: McElhanney Kamloops 710 Laval Crescent, Kamloops, BC, V2C5P3, CA







Wed Oct 25, 2023 PM Peak (2:45 PM - 3:45 PM) All Classes (Motorcycles, Lights, Single-Unit Trucks, Articulated Trucks, Buses, Pedestrians, Bicycles on Road, Bicycles on Crosswalk) All Movements M

McElhanney

Provided by: McElhanney Kamloops 710 Laval Crescent, Kamloops, BC, V2C5P3, CA

ID: 1125902, Location: 48.514216, -123.378549,

Site Code: TIN001622

Leg	Del Mo	nte Av	e				Del M	Driv	ewa	ay				Haliburton Rd											
Direction	Eastbou	ınd					Westb	ound					Nor	thbo	ound				Southbo	ound	l				
Time	L	T	R	U	App	Ped*	L	T	R	U	Арр І	ed*	L	T	R	U A	pp	Ped*	L	Т	R	U	Арр	Ped*	Int
2023-10-25 2:45PM	10	50	0	0	60	0	1	39	0	0	40	0	0	0	0	0	0	0	0	0	25	0	25	1	125
3:00PM	14	49	0	0	63	0	0	32	4	0	36	0	0	0	0	0	0	0	3	0	27	0	30	7	129
3:15PM	11	67	0	0	78	0	0	80	4	0	84	0	0	0	0	0	0	4	6	0	59	0	65	38	227
3:30PM	13	50	0	0	63	3	0	49	5	0	54	0	0	0	0	0	0	1	1	0	26	0	27	3	144
Total	48	216	0	0	264	3	1	200	13	0	214	0	0	0	0	0	0	5	10	0	137	0	147	49	625
% Approach	18.2%	81.8%	0%	0%	-	-	0.5%	93.5%	6.1%	0%	-	-	0%	0%	0%	0%	-	-	6.8%	0%	93.2% ()%	-	-	-
% Total	7.7%	34.6%	0%	0% 4	12.2%	-	0.2%	32.0%	2.1%	0% 3	34.2%	-	0%	0%	0%	0%	0%	-	1.6%	0%	21.9% ()% :	23.5%	-	-
PHF	0.857	0.806	-	-	0.846	-	0.250	0.631	0.650	-	0.643	-	-	-	-	-	-	-	0.450	-	0.581	-	0.570	-	0.693
Motorcycles	0	0	0	0	0	-	0	0	0	0	0	-	0	0	0	0	0	-	0	0	0	0	0	-	0
% Motorcycles	0%	0%	0%	0%	0%	-	0%	0%	0%	0%	0%	-	0%	0%	0%	0%	-	-	0%	0%	0% ()%	0%	-	0%
Lights	43	213	0	0	256	-	1	190	11	0	202	-	0	0	0	0	0	-	9	0	137	0	146	-	604
% Lights	89.6%	98.6%	0%	0% 9	97.0%	-	100%	95.0%	84.6%	0% 9	94.4%	-	0%	0%	0%	0%	-	-	90.0%	0%	100% ()% !	99.3%	-	96.6%
Single-Unit Trucks	0	1	0	0	1	-	0	3	0	0	3	-	0	0	0	0	0	-	0	0	0	0	0	-	4
% Single-Unit Trucks	0%	0.5%	0%	0%	0.4%	-	0%	1.5%	0%	0%	1.4%	-	0%	0%	0%	0%	-	-	0%	0%	0% ()%	0%	-	0.6%
Articulated Trucks	0	0	0	0	0	-	0	0	0	0	0	-	0	0	0	0	0	-	0	0	0	0	0	-	0
% Articulated Trucks	0%	0%	0%	0%	0%	-	0%	0%	0%	0%	0%	-	0%	0%	0%	0%	-	-	0%	0%	0% ()%	0%	-	0%
Buses	5	2	0	0	7	-	0	4	2	0	6	-	0	0	0	0	0	-	0	0	0	0	0	-	13
% Buses	10.4%	0.9%	0%	0%	2.7%	-	0%	2.0%	15.4%	0%	2.8%	-	0%	0%	0%	0%	-	-	0%	0%	0% ()%	0%	-	2.1%
Bicycles on Road	0	0	0	0	0	-	0	3	0	0	3	-	0	0	0	0	0	-	1	0	0	0	1	-	4
% Bicycles on Road	0%	0%	0%	0%	0%	-	0%	1.5%	0%	0%	1.4%	-	0%	0%	0%	0%	-	-	10.0%	0%	0% ()%	0.7%	-	0.6%
Pedestrians	-	-	-	-	-	3	-	-	-	-	-	0	-	-	-	-	-	5	-	-	-	-	-	48	
% Pedestrians	-	-	-	-	-	100%	-	-	-	-	-	-	-	-	-	-	-	100%	-	-	-	-	- 9	98.0%	-
Bicycles on Crosswalk	-	-	-	-	-	0	-	-	-	-	-	0	-	-	-	-	-	0	-	-	-	-	-	1	
% Bicycles on Crosswalk	-	-	-	-	-	0%	-	-	-	-	-	-	-	-	-	-	-	0%	-	-	-	-	-	2.0%	-

^{*}Pedestrians and Bicycles on Crosswalk. L: Left, R: Right, T: Thru, U: U-Turn

Wed Oct 25, 2023

PM Peak (2:45 PM - 3:45 PM)

All Classes (Motorcycles, Lights, Single-Unit Trucks, Articulated Trucks, Buses, Pedestrians, Bicycles on Road, Bicycles on Crosswalk) All Movements

ID: 1125902, Location: 48.514216, -123.378549,

Site Code: TIN001622

Out: 337

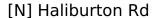
In: 264

[W] Del Monte Ave



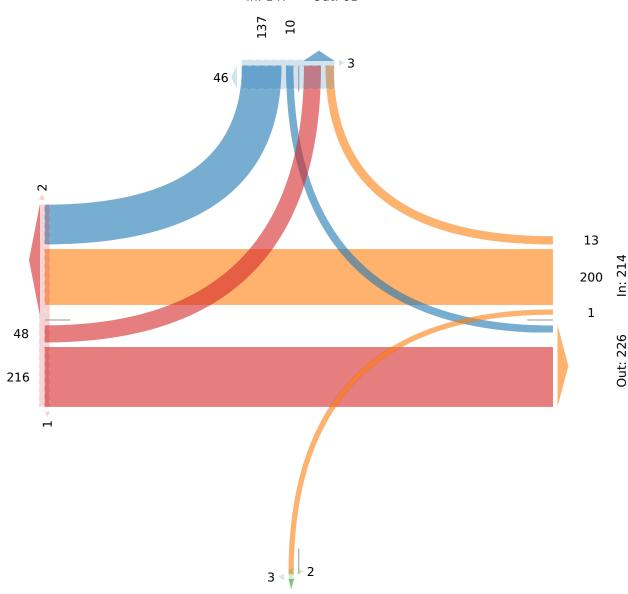
McElhanney

Provided by: McElhanney Kamloops 710 Laval Crescent, Kamloops, BC, V2C5P3, CA



Total: 208





Out: 1 In: 0 Total: 1 [S] Driveway